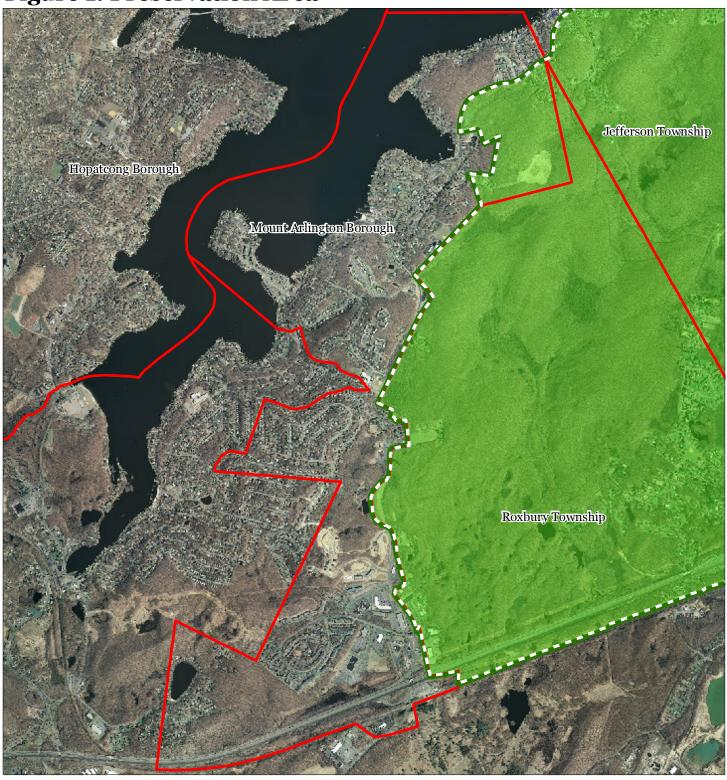
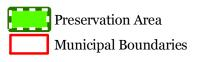
Figure 1: Preservation Area







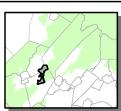
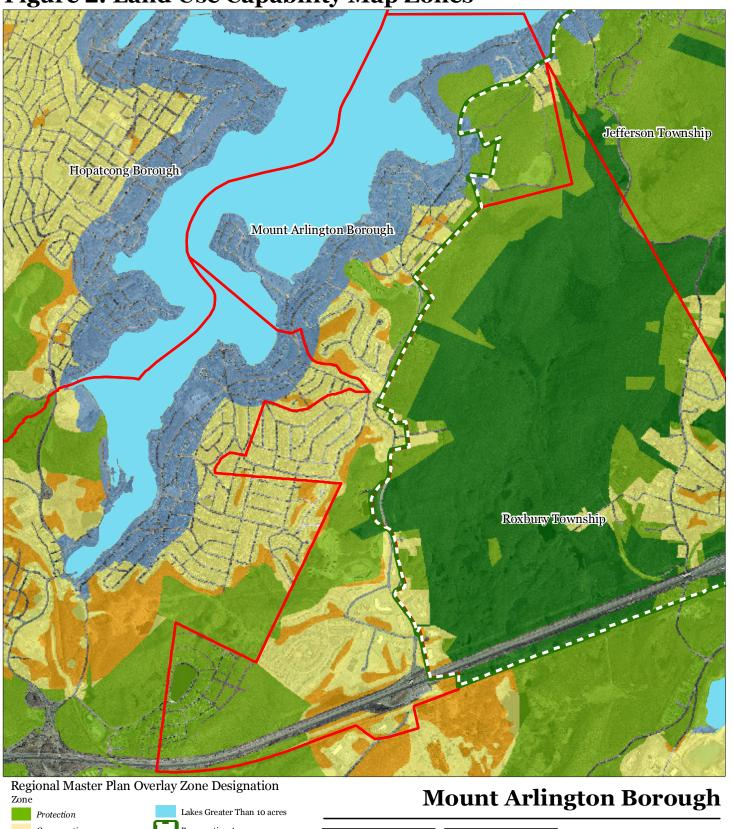
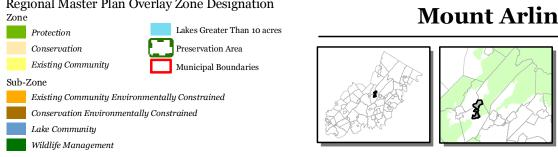




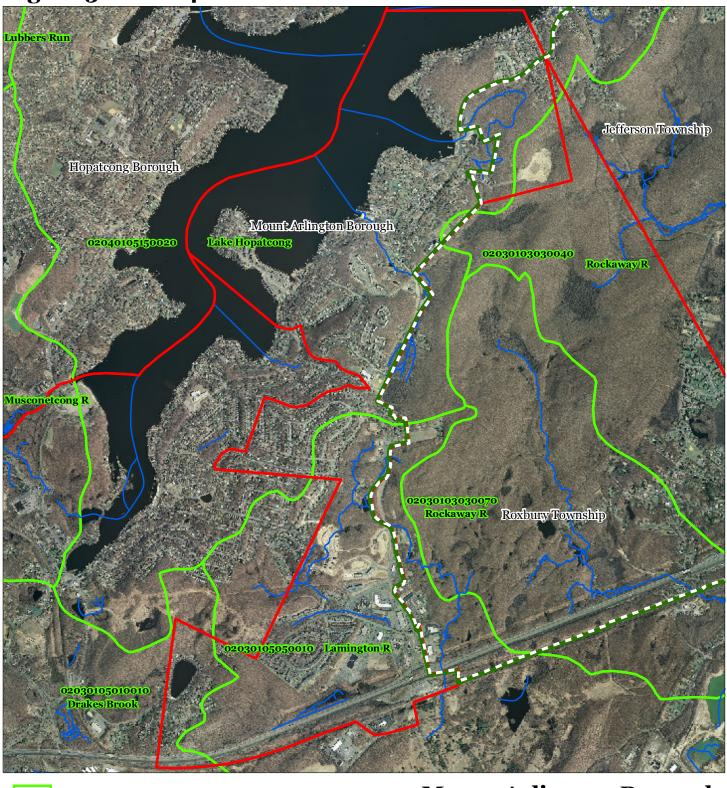
Figure 2: Land Use Capability Map Zones

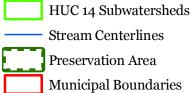




# 1 inch = 0.416 miles Highlands Council

Figure 3: HUC 14 Boundaries

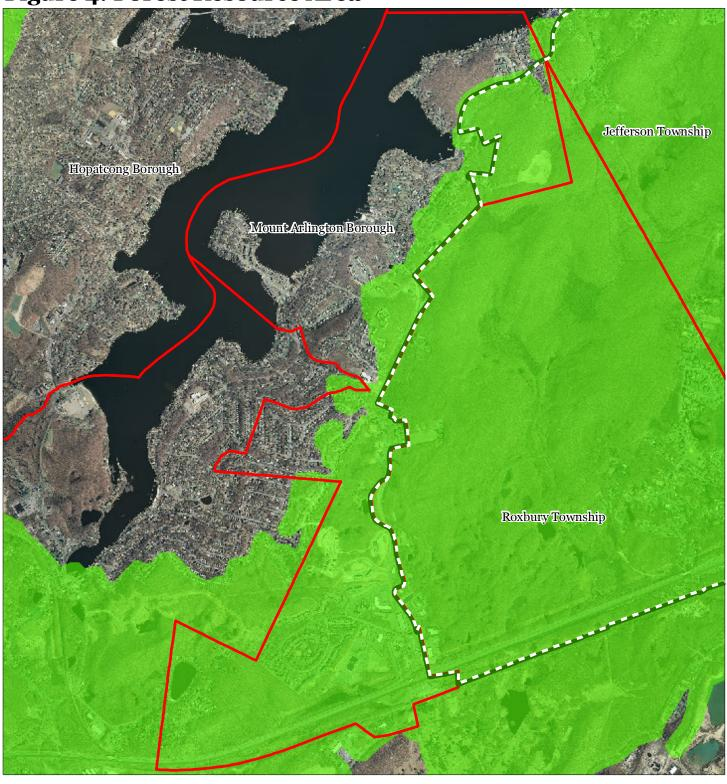


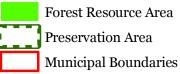






**Figure 4: Forest Resource Area** 



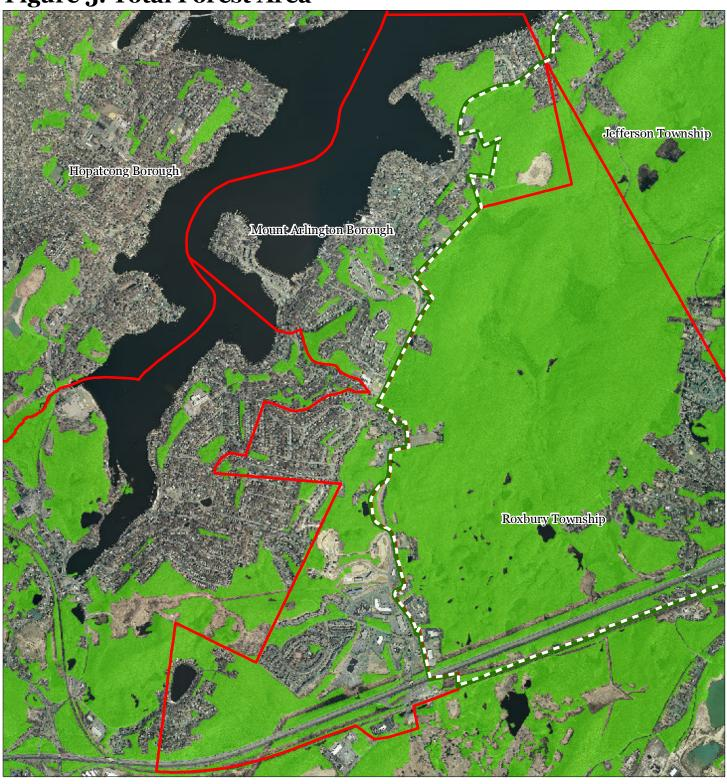


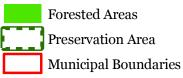






**Figure 5: Total Forest Area** 











**Figure 6: Forest Subwatersheds** 

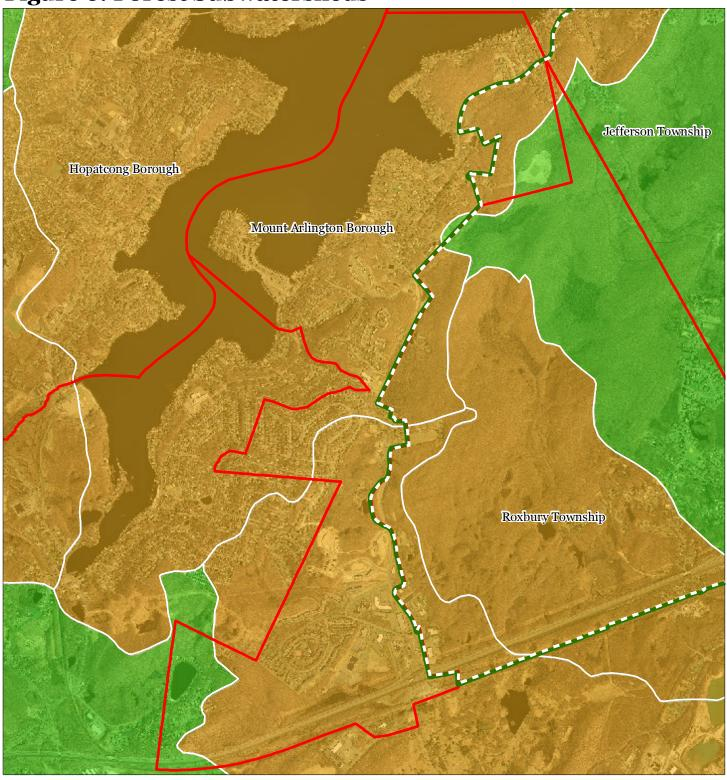








Figure 7: Highlands Open Waters

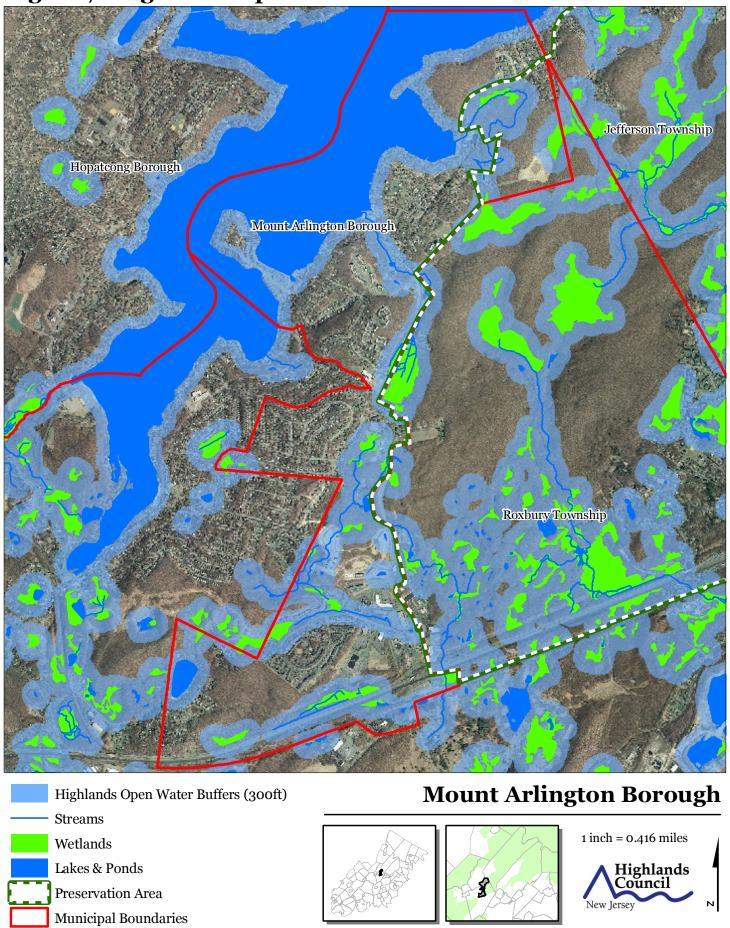
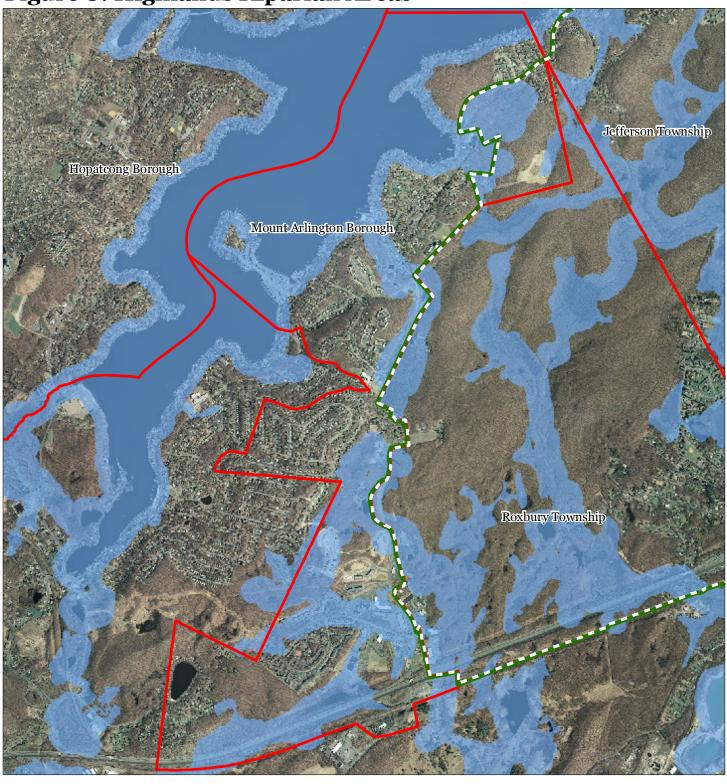
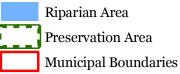


Figure 8: Highlands Riparian Areas

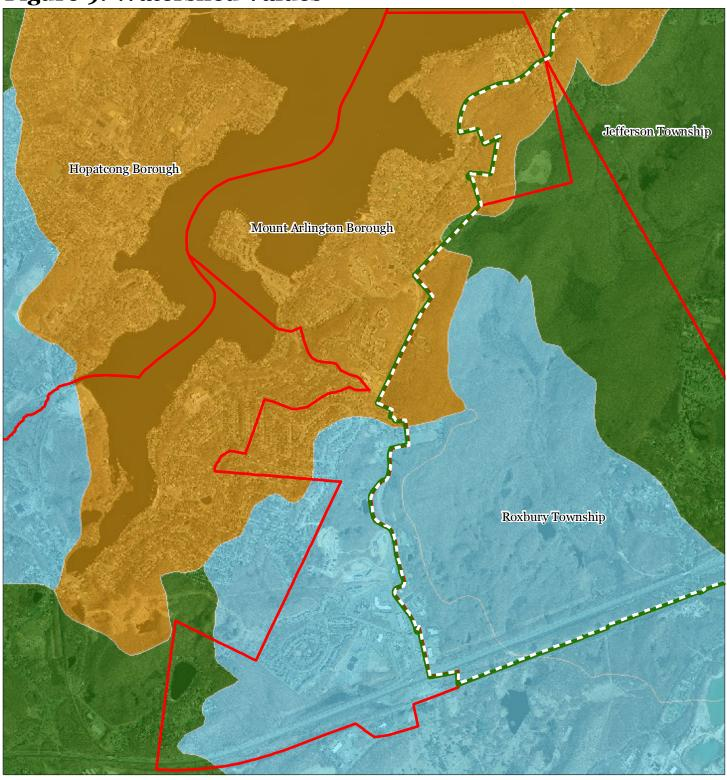








**Figure 9: Watershed Values** 



#### Watershed Values by HUC14 Subwatershed

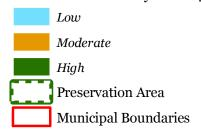
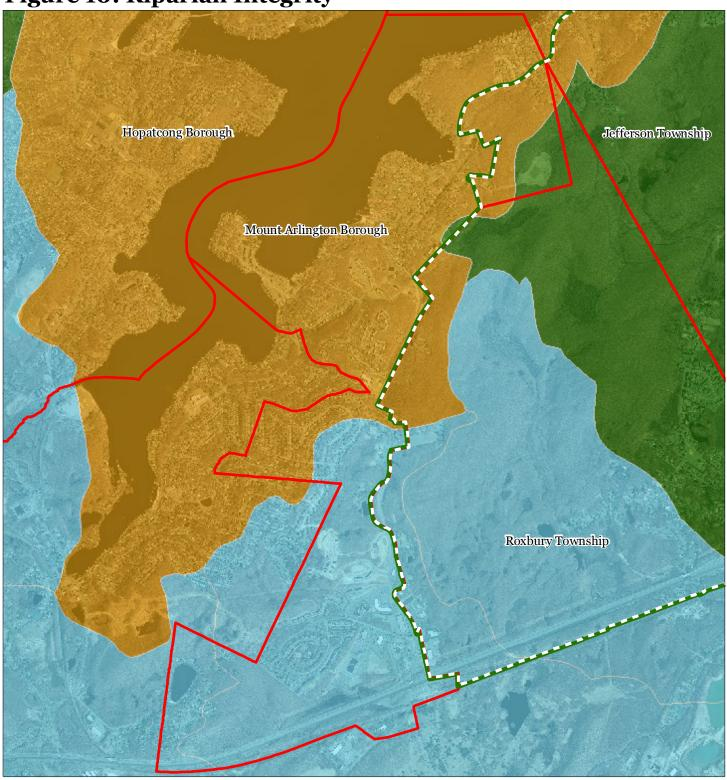
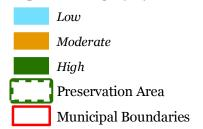


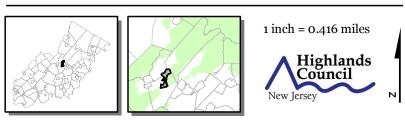


Figure 10: Riparian Integrity



#### Riparian Integrity by HUC14 Subwatershed





**Figure 11: Steep Slopes Protection Areas** 

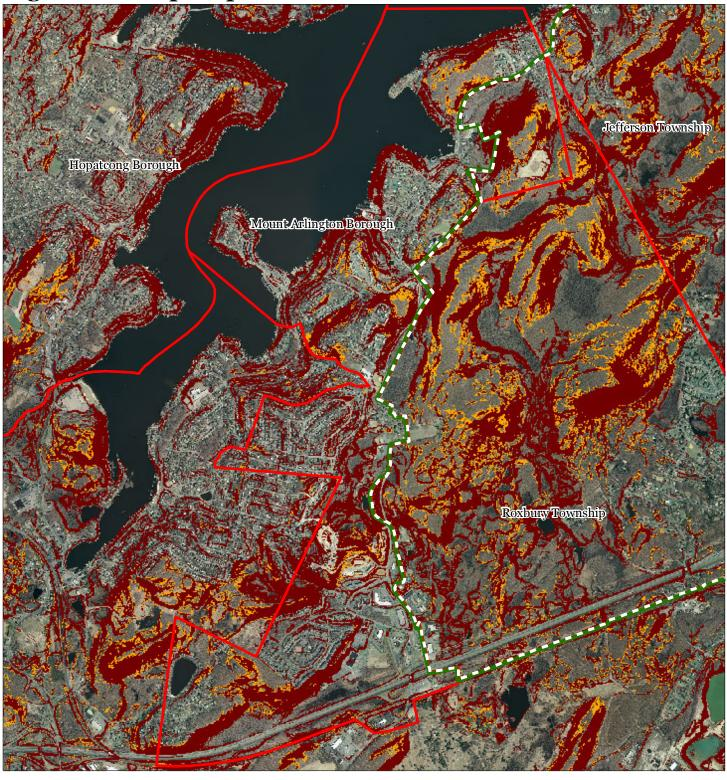










Figure 12: Critical Wildlife Habitat

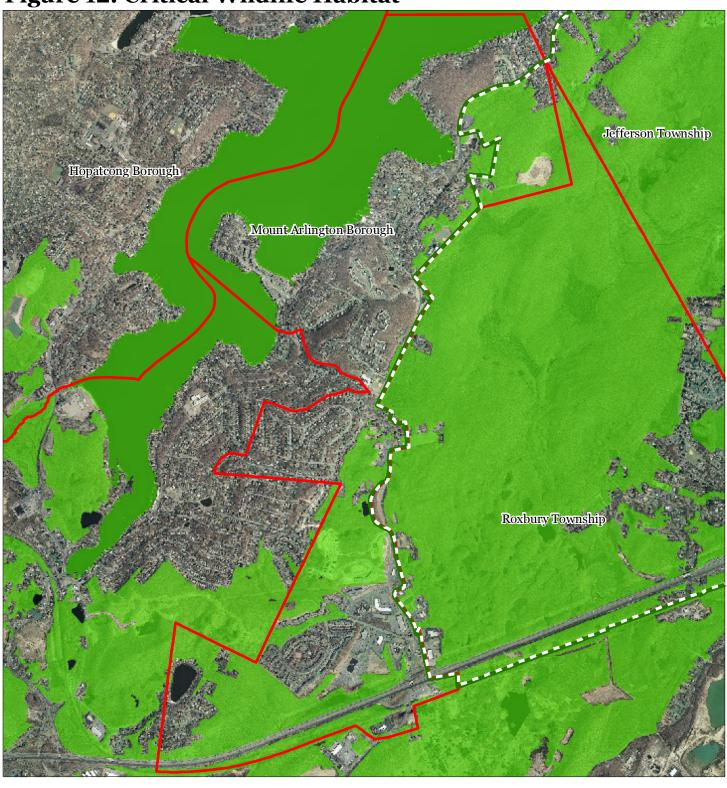


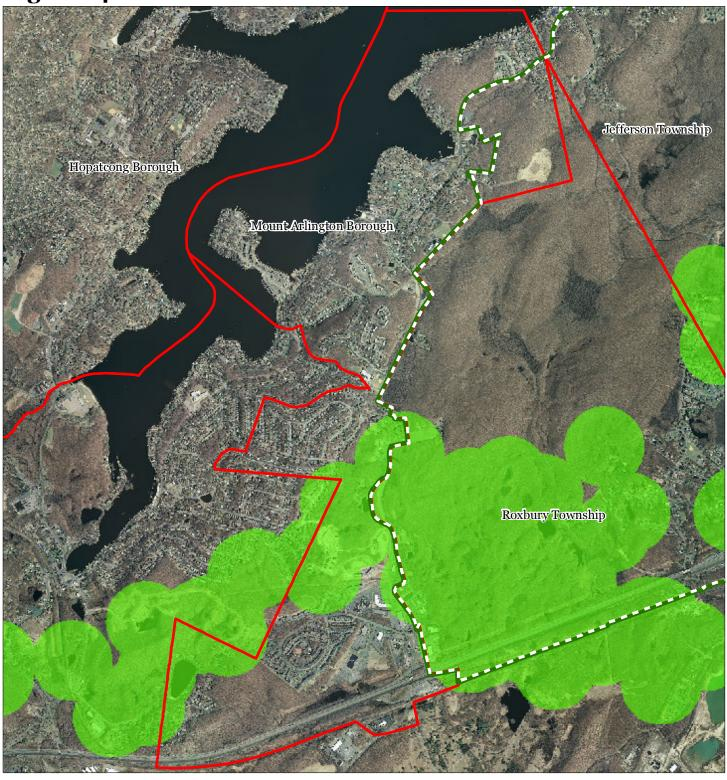








Figure 14: Vernal Pools





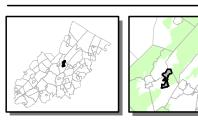




Figure 15: Preserved Lands

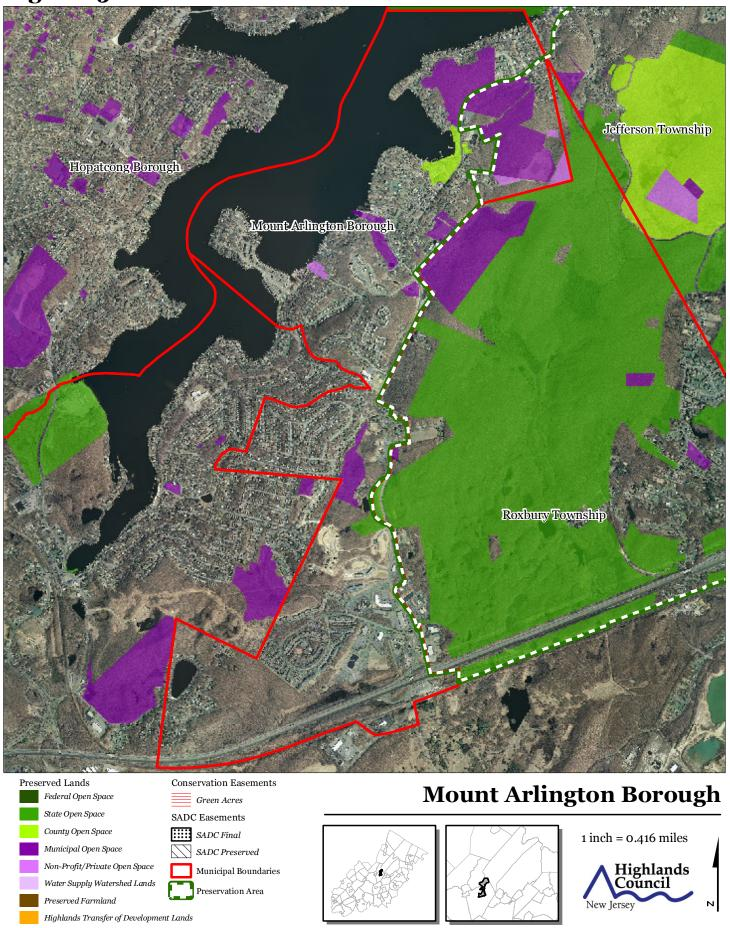
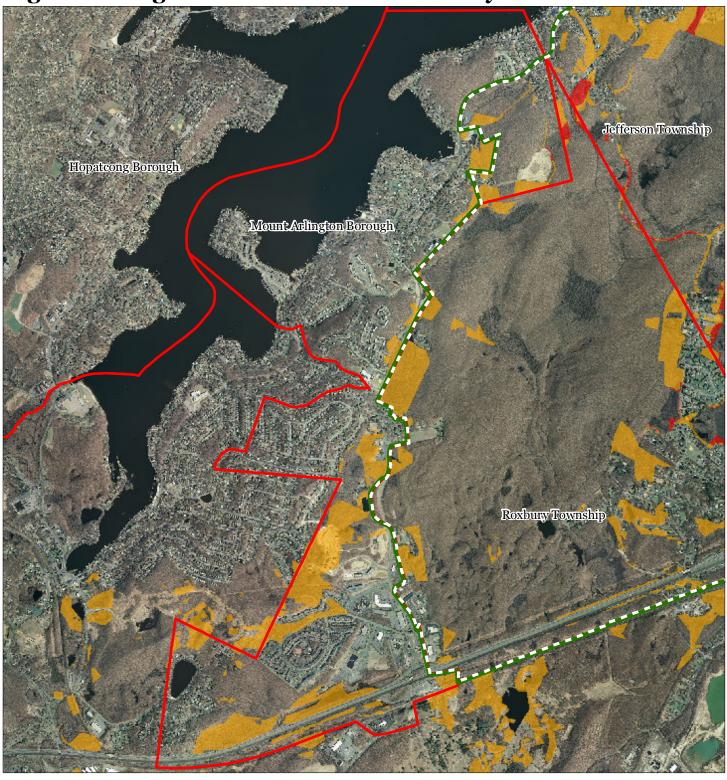
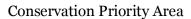


Figure 16: Highlands Conservation Priority Areas







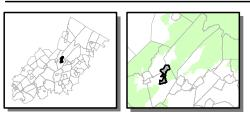
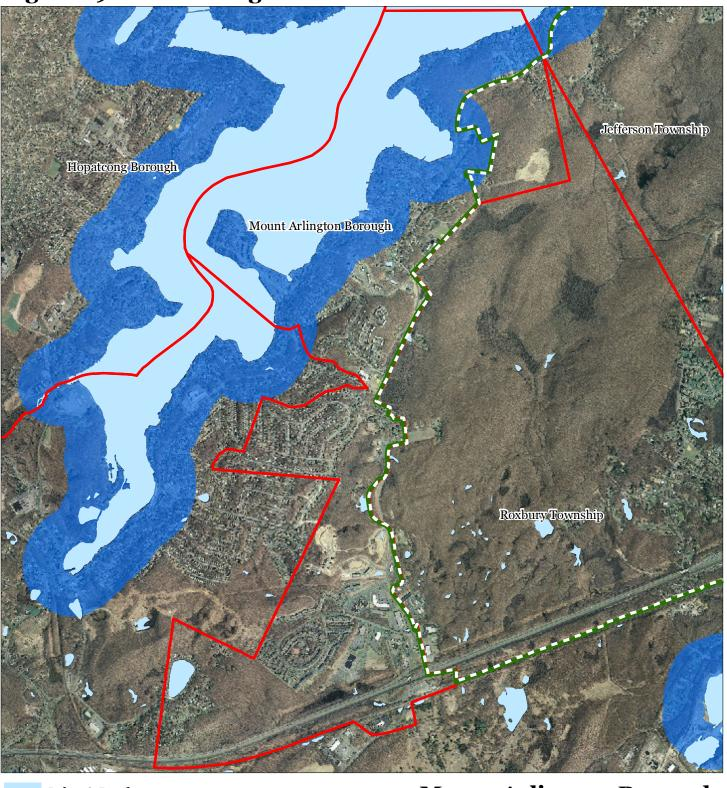




Figure 19: Lake Management Areas



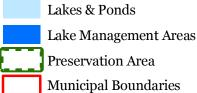
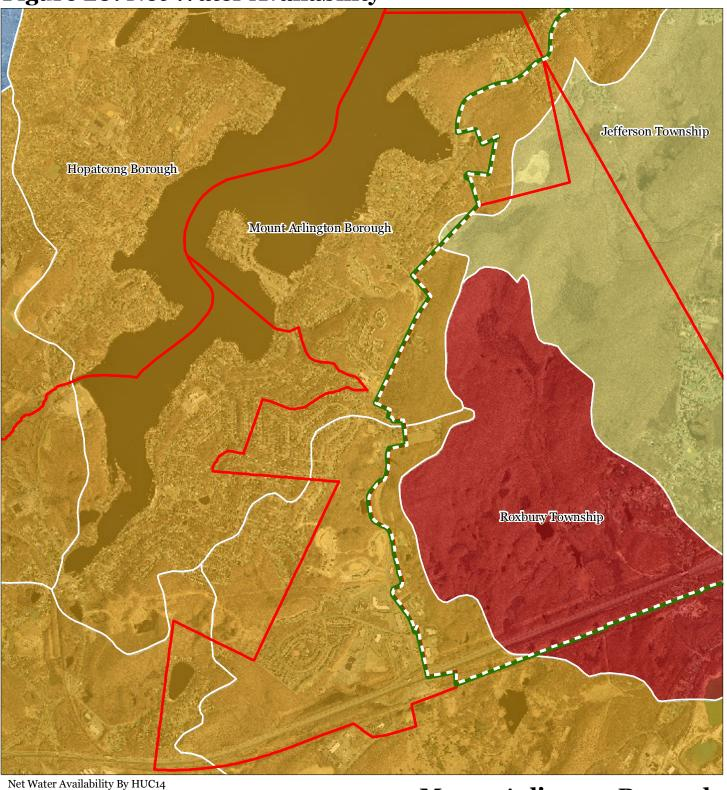








Figure 20: Net Water Availability



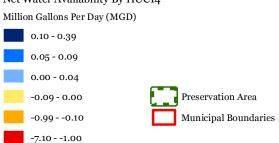
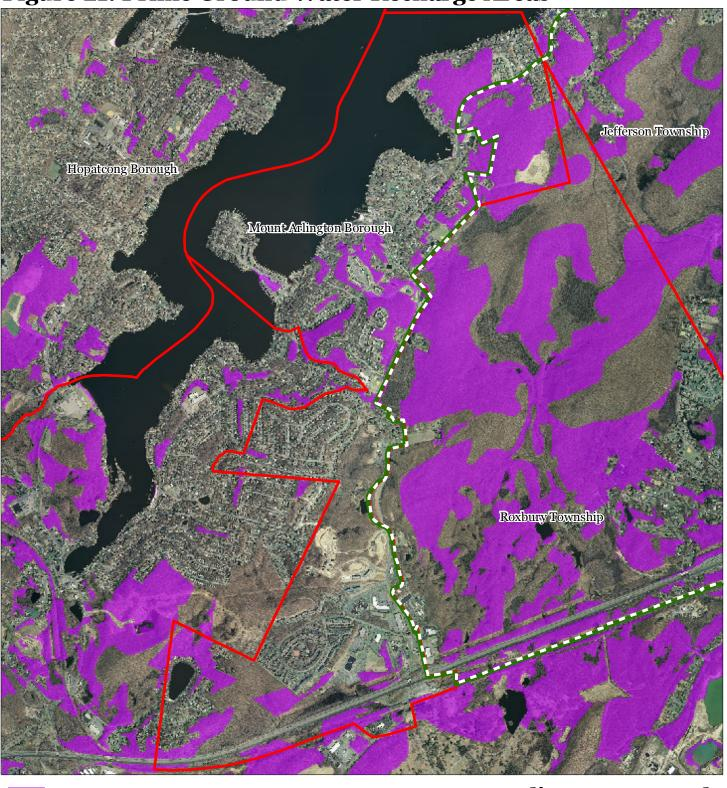




Figure 21: Prime Ground Water Recharge Areas



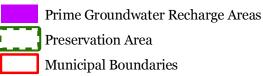
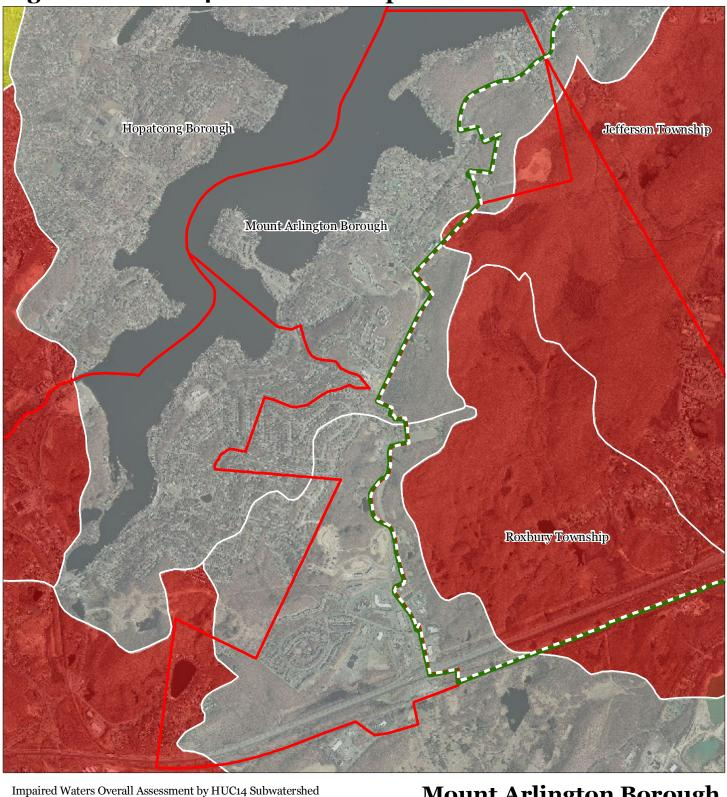








Figure 22: HUC 14s on NJDEP Impaired Waters List

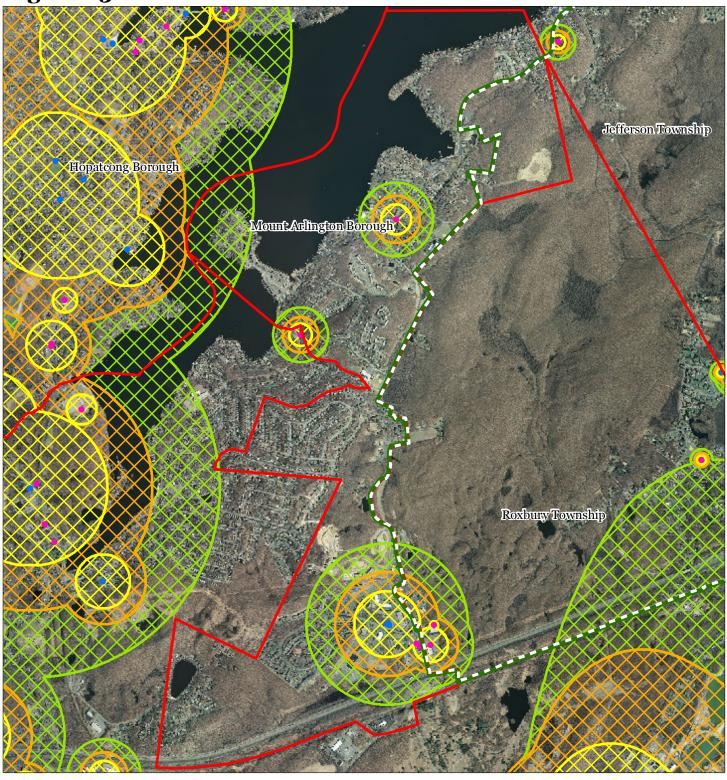


#### Non Impacted Insufficient Data Available Moderate Water Quality Impaired Preservation Area Municipal Boundaries





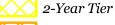
Figure 23: Wellhead Protection Areas



- **Public Community Wells**
- **Public Non-Community Wells**

#### Wellhead Protection Areas







12-Year Tier

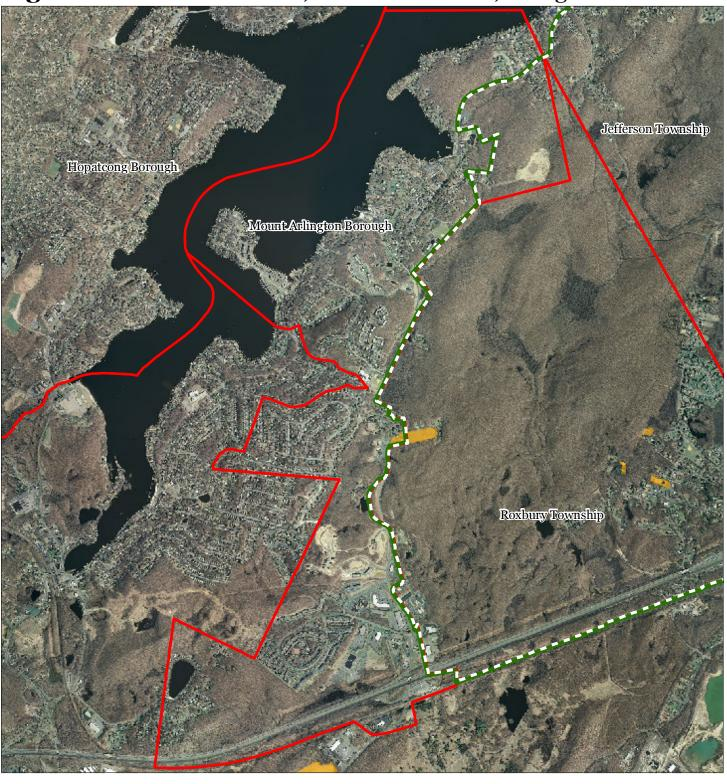


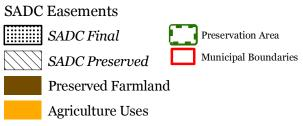






Figure 26: Preserved Farms, SADC Easements, All Agricultural Uses





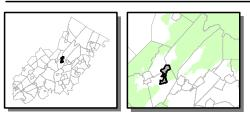
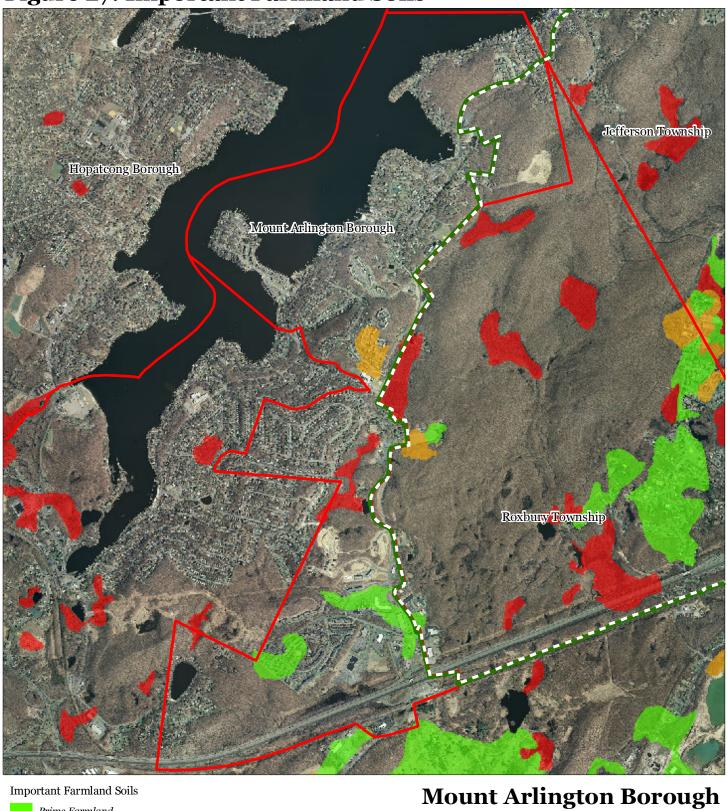




Figure 27: Important Farmland Soils



#### Prime Farmland Farmland of Local Importance $Farmland\ of\ Statewide\ Importance$ Farmland of Unique Importance Preservation Area Municipal Boundaries





Figure 28: Historic, Cultural, and Archaeological Resources Inventory

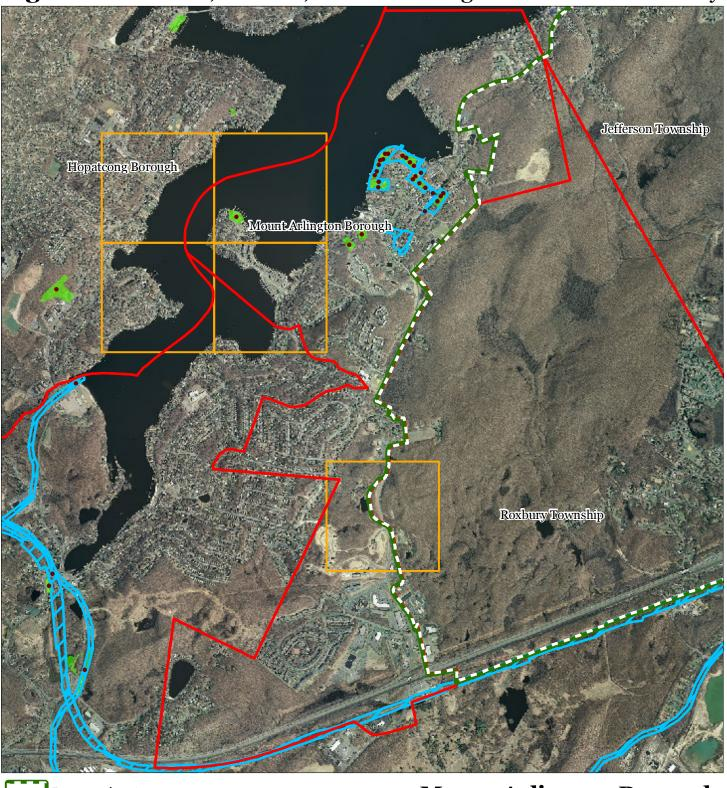
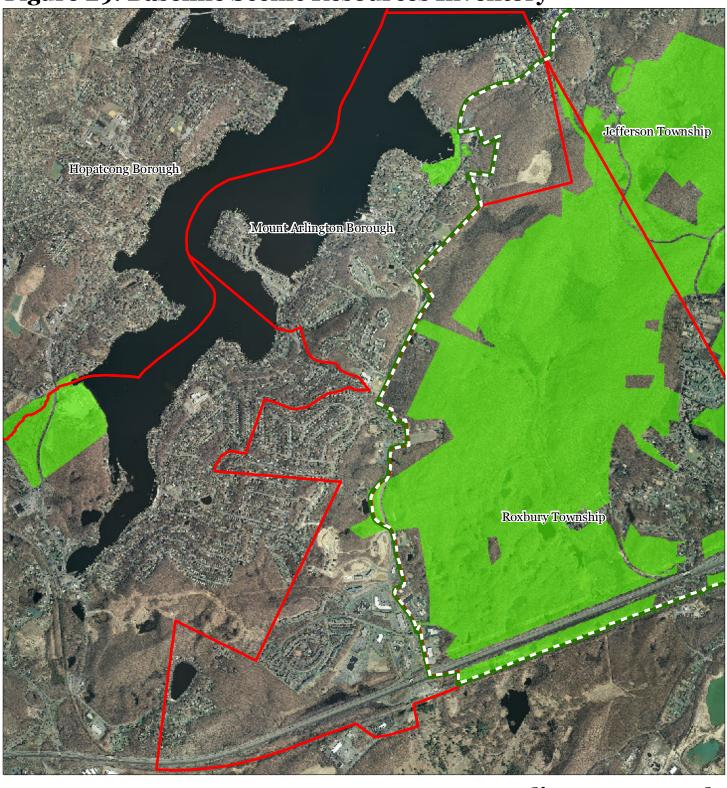


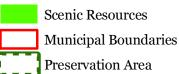






Figure 29: Baseline Scenic Resources Inventory







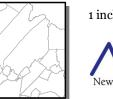
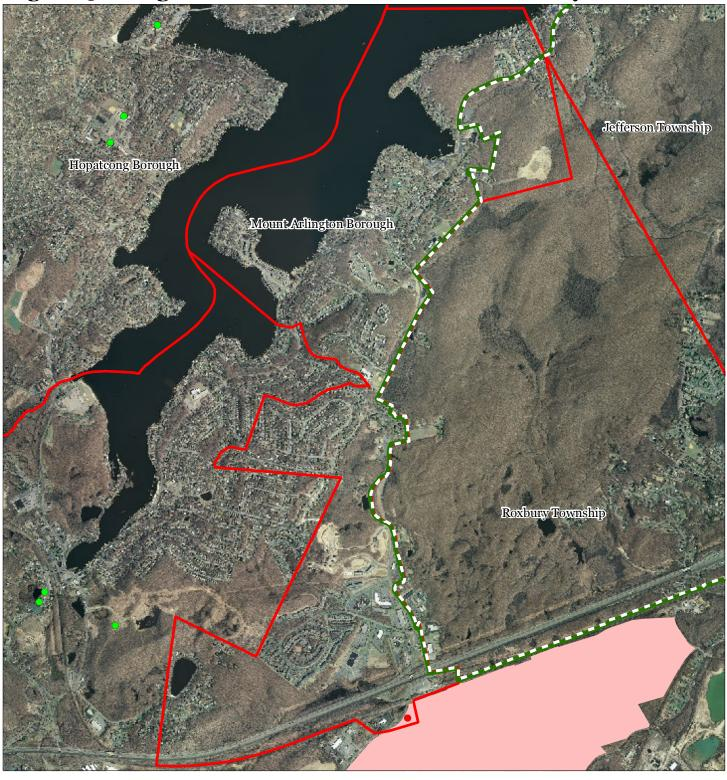




Figure 30: Highlands Contaminated Site Inventory



**Highlands Contaminated Site Inventory** 

- Tier 1 Sites
- Tier 1 Sites (Polygons)
- Tier 2 Sites

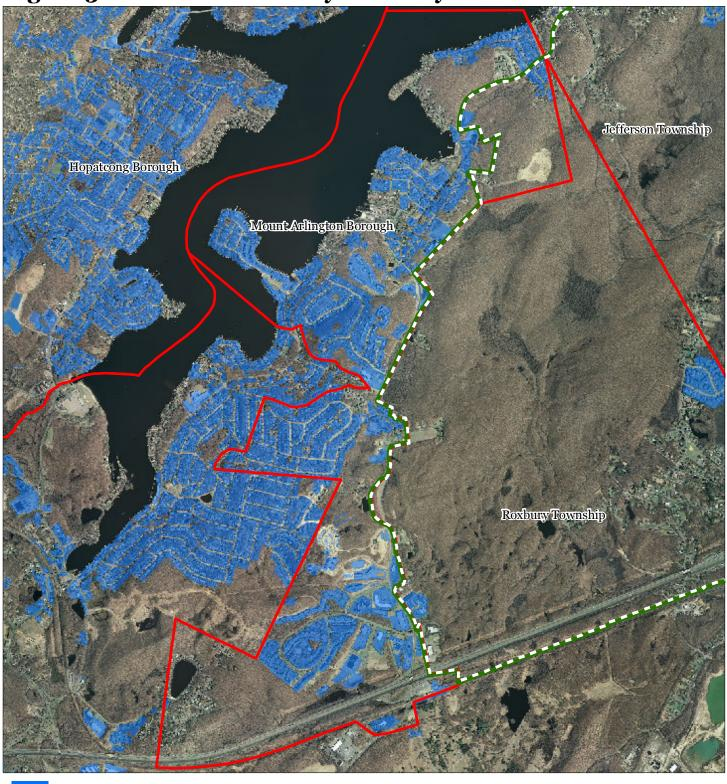








Figure 31: Public Community Water Systems



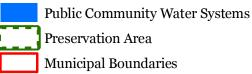
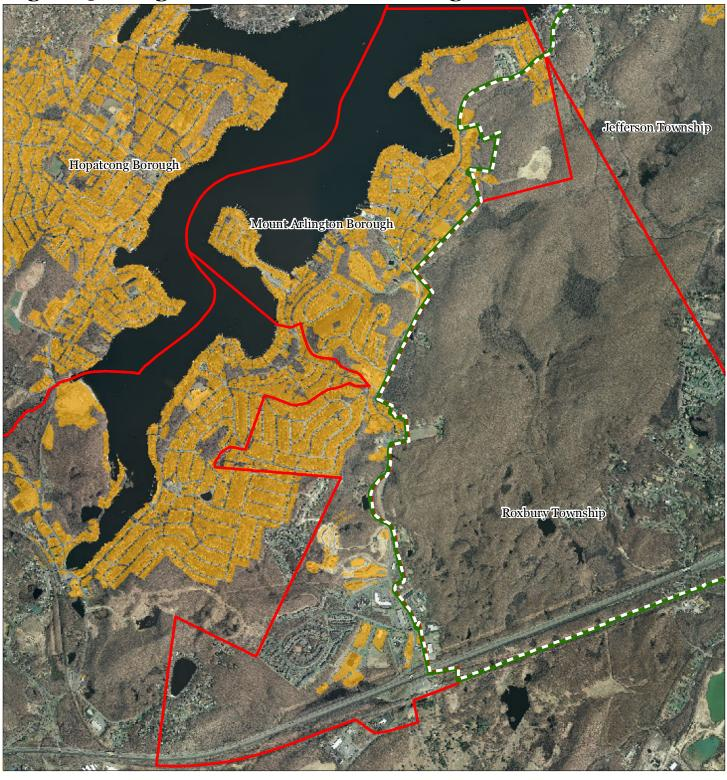






Figure 32: Highlands Domestic Sewerage Facilities



Highlands Domestic Sewerage Facilities

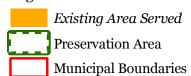
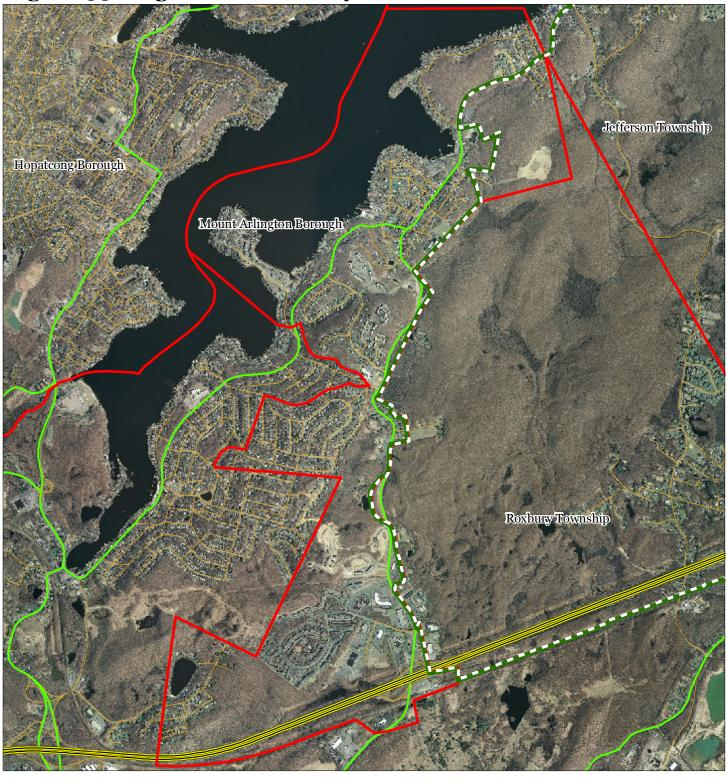








Figure 33: Highlands Roadway Network



#### Roadway Network

Interstate Highways

— U.S. Routes

State Routes

County Routes

Local Routes










Figure 34: Highlands Transit Network

